

FALL 2009

LOS ANGELES CORRAL

NUMBER 256



The old Butterfield Stage station at Vallecito, circa 1912. (Courtesy the Hemet Area Museum)

The Southern Emigrant Trail By Phil Brigandi

The Southern Emigrant Trail has a long and interesting history. In its heyday, it was the major overland route in and out of Southern California. It played a part in every era of our history for more than a century. Its most famous era was the period from the start of the Mexican War, through the California Gold Rush, and on to the days of the Butterfield stage. But unlike many other early overland trails, the Southern Emigrant Trail survived the coming of the railroad, and was still being used to cross the California desert well into the 20th Century. The Southern Emigrant Trail has been known by a variety of different names over the years. In Mexican times it was the Sonora Road. Later it was the Gila Trail, the Fort Yuma Road, or simply the Southern Route. It first came to be known as the Emigrant Road, or the Emigrant Trail, during the Gold Rush years. The name Southern Emigrant Trail did not become popular until the 1930s, but it captures the history of the trail very well.

East of the Gila River, there was no one overland trail. Instead, a network of trails crossed (*Continued on Page 3*)

Southern Emigrant Trail

(Continued from Page 1)

the Southwest, combining to eventually converge on the Gila River. From there, a single trail followed the Gila down to Yuma Crossing.

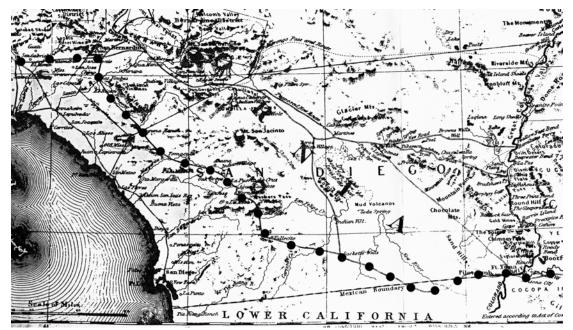
After crossing the Colorado, the Southern Emigrant Trail dipped south into Mexico to avoid the Algodones sand dunes in Imperial County, re-entering the United States along the New River at Calexico. Most overland travelers agreed that the worst stretch of the trail was from there to Carrizo Creek, across what is now Imperial County.

Carrizo was the first dependable water after 90 miles of hand-dug wells and intermittent streams. Not good water, mind you, just dependable. From there it was on to the oasis at Vallecito, then the tough, rocky climb over the Campbell Grade to Mason Valley. Next came the squeeze through Box Canyon, and the easy pull across Blair Valley – now a popular camping spot in the Anza-Borrego Desert State Park.

The long grade up the San Felipe Valley to Warners Pass (today's Teofulio Summit) finally brought travelers out of the desert. At Warners Ranch, the main trail divided, with one branch heading off to San Diego, and the other continuing on through Temecula and Isaac Williams' Rancho del Chino on its way to Los Angeles.

First to follow the trail were the Indians, who probably followed animal trails to find the watering places along the way. The trail served as a trade route between the mountain valleys and the Colorado River, and connected the villages and gathering sites scattered across the desert. An American soldier in 1846 noted, "The constant seeing of pieces of pottery [along the trail] shows that the Indians have traversed it [since] time out of mind."

The famed Anza Trail also crossed the Colorado River at Yuma, but then turned north and east, across the Borrego Valley, eventually leaving the desert by way of Coyote Canyon. For a few brief years, the Anza Trail was the major overland route in and out of California. Two Spanish settlements were even established on the Colorado River, near the Yuma Crossing, to guard and develop the area. But relations with the Yuma people soon soured, and in 1781 both settlements were destroyed, and most of the settlers killed.



The Southern Emigrant Trail (highlighted) as shown on "Bancroft's Map of the Colorado Mines," published in 1863. (Brand Book #10)



Alamo Mocho (the chopped cottonwood) was one of the best-known watering places along the Mexican portion of the trail. Today, it is within sight of the Mexicali Airport. (Author's photo, 2007)

Spanish military forces were soon marching down the Anza Trail to launch a series of reprisals, and to free the settlers who had been taken captive. In April, 1782, Captain Pedro Fages led a group of soldiers out to the river along the Anza Trail. But on their return, at San Sebastian Marsh (Harpers Well), Fages and his men turned west to Carrizo, and continued up past Vallecito into Mason Valley, and then followed Oriflamme Canyon into the Cuyamaca Mountains, finally reaching San Diego.

Fages explored this Oriflamme-Vallecito-Carrizo route again in September of 1782, and apparently in 1785. Two years later, while serving as governor, Fages proposed that a garrison be stationed at Vallecito, in hopes of reviving the overland route to Mexico. But with the Yuma Crossing still closed to the Spanish, nothing came of the plan.

It was not until Mexico broke away from Spain in 1821 – taking California with them - that the government again began to take an interest in the old desert trails. Talk of reopening an overland route across the desert began in the early 1820s. Then in July of 1824, Lt. Santiago Argüello led a contingent of soldiers out from the San Diego Presidio to the Colorado River, chasing horse thieves. They entered the desert via Warner Pass, and continued down past Vallecito and Carrizo and on to the river.

Soon after, Mexican soldiers sought a new route to the Yuma Crossing over the San Gorgonio Pass and down the Coachella Valley. To try to hold the route open, a crude fort was established in Imperial Valley, on the west bank of the New River. It was abandoned after an Indian attack in April, 1826, that left three soldiers dead and three wounded.

It soon became apparent to the Mexican explorers that the Vallecito-Carrizo route was a better choice than the San Gorgonio Pass, and in 1826 Gov. Echeandía recommended it as the official overland mail route to Sonora. The trail became known as the Sonora Road, and by the 1830s was a regular route of travel.

The Mexicans were not the only ones following the Sonora Road. American fur trappers and traders were on the trail by 1831. J.J. Warner came over the trail late that year in a party led by David Jackson, to buy mules for the New Mexican market. Isaac Williams came with trapper Ewing Young a few weeks later. Both Warner and Williams would later return to settle along the trail.


In 1832, English botanist Dr. Thomas Coulter (the namesake of the Coutler Pine) went to the Colorado River and back along the trail, collecting specimens. In his notes, he mentions both San Felipe and Carrizo by those names. Vallecito probably also received its name around this time.

In 1834, Luis Arenas received a provisional rancho grant to the San Felipe Valley, and may have moved some of his cattle into the area. After Arenas abandoned his claim, the land was granted to Felipe Castillo in 1846. Castillo's 10,000-acre Rancho Valle de San Felipe was the easternmost rancho in California, and it was hoped that by occupying the valley, Castillo and his vaqueros could help "keep vigilance on that part of the frontier."

It was the Mexican War that first brought the Southern Emigrant Trail to the attention of most Americans. Soon after the outbreak of war in 1846, General Stephen Watts Kearny and his "Army of the West" set off from Ft. Leavenworth, Kansas to attempt to capture the Mexican territories of New Mexico and California.

New Mexico was quickly subdued, and leaving most of his men there, Kearny continued on to California with 110 men from the First Dragoons. They reached Carrizo Creek on November 28, 1846. Lt. William H. Emory, whose official account of the march was later widely read, reported that the next day, while marching on to Vallecito:

The day was intensely hot, and the sand deep; the animals, inflated with water and rushes, gave way by the scores; and, although



Looking up the San Felipe Valley from the top of Granite Mountain. The trail ran close to the modern highway (Route S-2). Warner Pass is located on the upper left. (Author's photo, 1999)

we advanced only sixteen miles, many did not arrive at camp until 10 o'clock at night. It was a feast day for the wolves [coyotes?] which followed in packs close on our track, seizing our deserted brutes and making the air resound with their howls as they battled for the carcasses.

General Kearny believed California was already firmly in American hands, but he found out differently on December 6, 1846, when his men were overrun by a force of California lancers at San Pasqual. The war was not over yet.

In an effort to reinforce California, the Army turned to Brigham Young and his Mormon followers, who were beginning to make their way to the Salt Lake Valley. The Mormon officials agreed to allow nearly 500 young men to enlist for one year in what became known as the Mormon Battalion. Besides serving as a convincing display of loyalty during wartime, the enlistment also meant the U.S. Government would be footing the bill for moving these men across the continent, and their pay would help fund the migration of the rest of the Mormons to their new Zion in Utah.

The Mormon Battalion was under the command of a regular Army officer, Lt. Col. Philip St. George Cooke. His orders were to march the Battalion to California; but unlike Kearny's troops, they would be traveling with heavy supply wagons. The Battalion left Fort Leavenworth six weeks after Kearny, and reached Carrizo Creek on January 16, 1847 after three days and two nights without finding any water on the desert. "We were all weary & fatigued," Private Henry Boyle wrote in his diary, "nearly naked & barefoot but our burning thirst drowned every other suffering. At the Summit of every hill ... how eagerly did we look forward and around us for the long expected watering place, but we were as often disappointed."

By then, the Battalion had abandoned all but five of their wagons. After refreshing themselves in the slightly alkali waters of Carrizo Creek, they pushed on up the sandy wash to "Bajiocito" (as Cooke spelled it) – "altogether, it is the worst 15 miles of road since we left the Rio Grande," he noted.

While they were camped at Vallecito, word



Box Canyon, between Mason Valley and Blair Valley, on the Anza-Borrego Desert, was one of the most notorious stretches of the Southern Emigrant Trail. (Courtesy the Hemet Area Museum)

reached the Battalion that the Mexican forces at Los Angeles had capitulated five days before. The war was over.

But the next day, the Mormon Battalion discovered they still had one last obstacle to face. When they reached Box Canyon on January 19th, they found their wagons simply would not fit through the narrow, rocky gap. With Cooke leading the work, the men used axes and, he reported, "hewed a passage through a chasm of living rock." The first wagon was unloaded, pulled apart, and carried through the pass. The second wagon, also emptied, was lifted by hand over the rocky barriers. But by the end of the day the trail had been widened, and the final wagons were driven through – the first wagons ever driven across the desert into Southern California.

Or were they? Cooke noted in his journal a few days before, "The guides had told me it was a good, firm road, with a very narrow canyon for a short distance, but that a Mr. Ward's wagon from Sonora had passed it, and no doubt we could."

Box Canyon (also sometimes called Cooke's Pass, or Devil's Canyon) remained a famous landmark on the trail for years to come. John R. Bartlett came through the canyon with the U.S. Boundary Commission in 1852, and left this description:

This defile consists of perpendicular walls of rock about fifteen feet high, and of a width barely sufficient for wagons to pass. In its bed are large masses of rock reaching to the axletrees. At the narrowest point one of the wagons stuck fast: but after taking out the mules, by dint of lifting and prying, we at length got through. The space here was but two inches wider than the axletrees of the wagons. There were also several steep and rocky descents where the wheels had to be locked and the wagons held back with ropes.

Lorenzo Aldrich put it more succinctly in 1849 – "It is the most hideous road I ever saw."

Though the Mexican War was over, in the fall of 1848 Major Lawrence Graham and his Second Dragoons were dispatched from Chihuahua to California to reinforce the troops stationed here. With 275 soldiers and 160 wagons tended by more than 200 teamsters, Graham's men made a formidable force crossing the desert.

Even crossing in wintertime, water was a problem. Cave Couts (who later settled in San Diego County) reported that across the 87 miles from Yuma Crossing to Carrizo Creek, only one spot – 35 miles from the river – had water which "can be used."

Graham and his Dragoons spent most of December of 1848 camped at Vallecito; they threw up some sod walls for shelter, and both man and beast tried to recover from the rigors of the desert. They noticed that the trail into California was growing busier and busier each day. Before long, they found out the reason why.

In January of 1848, a carpenter named James Marshall had picked up a few flecks of gold out of the tail race of a sawmill he was building for John Sutter. Within a few weeks, the word had leaked out. Gold! Gold from the American River! The California Gold Rush was on.

The '49ers have become a part of our American mythology, but the Gold Rush was nearly a year old before they began to arrive. The first outsiders to reach the new California gold fields came from Mexico in 1848, and they came across the Southern Emigrant Trail. Cave Couts noted in December of 1848, "The whole state of Sonora is on the move, are passing us in gangs daily, and say they have not yet started."

Between October 1848 and April 1849, an estimated 5,000 to 6,000 miners left Sonora for California. In April of 1850, Yuma Crossing ferryman A.B. Lincoln claimed he had transported more than 20,000 Mexicans across the river since first of the year.

The Mexican miners mostly worked the southern Mother Lode country, leaving behind towns with names like Sonora, and Hornitos. Some had already made their pile (or simply given up) and were returning home along the Southern Emigrant Trail as the American '49ers were on their way in. Others were eventually driven out of the gold fields by the American miners, who saw no reason to share the rich ground with outsiders. About a third of the 60,000 or so '49ers who came overland to California came by way of the Southern Emigrant Trail – perhaps as many as 20,000 of them. Thousands more followed in their wake as the Gold Rush continued on into the 1850s. Yet the trail is hardly mentioned in most histories of the Gold Rush.

Most of the '49ers who traveled the Southern Emigrant Trail came from the South. About 3,000 miners came by way of Texas in 1849, another 3,000 left through Arkansas that spring and summer, and about 2,500 more came via Missouri on the Santa Fe Trail (though some of them followed the Old Spanish Trail into California across the Mojave).

Back on the desert in '49 with the United States Boundary Commission, Cave Couts met so many Southerners on the trail that he began to wonder if there was anyone left in Arkansas. If there were, the former Tennessean joked in his journal, "it is more numerously populated than I had anticipated."

Many of the '49ers carried Lt. Emory's newly published journal of the Kearny march. Others simply made their way as best they could. Camped at Vallecito in September, 1849, Couts complained,

[I] have been troubled nearly to death by the emigrants inquiring the route to Los Angeles and San Diego. If I have made one I have made a hundred way-bills [maps] for them in the last three days.

Unlike the northern route, the Southern Emigrant Trail was open all year, with the '49ers still crossing the Southwestern deserts in the heat of summer. Then there was the crossing of the Colorado River – a challenge any time of year. Steep banks, swift water, and quicksand made it a dangerous proposition.

The first of several ferry boat operations at Yuma was established at the beginning of 1850. It was soon taken over by what historian Arthur Woodward called "a gang of greedy, unscrupulous hoodlums" who were all murdered in April, 1850.

Soon after that, a new company was formed under the management of William Ankrim

and Louis Jaeger. They began service in August of 1850, with a boat built of local cottonwood lumber. Within the first year, they carried more than 40,000 passengers over the river. Eventually Jaeger took over the entire operation, and by buying out his competitors, took control of all the ferry business on the lower Colorado. It was a booming business until 1877, when the Southern Pacific built the first bridge across the river.

To help keep the crossing open, Fort Yuma was established in 1850. Army supply trains now regularly crossed the desert, and a supply depot was established at Vallecito. By 1852, a one-room "soddy" had been built there. The Army also maintained a semiweekly mail service between San Diego and Fort Yuma for most of the 1850s.

William B. Chamberlain kept one of the most detailed journals of the Southern Emigrant Trail. On August 15, 1849, he and his companions reached the dry lower stretches of Carrizo Creek. He writes:

The sight of the dry creek bed would not allay our thirst, and we made all haste up it until we reached the head, where a small rivulet is formed by the water oozing out of the ground in several places, flowing a short distance, and then disappearing in the sand. In our eagerness to reach water, it was the best man, or rather, the best animal foremost. We were scattered all along the way, and the last of the company did not get up for two hours after the first. We reached this point at 11 a.m. The water, though clear as crystal, has a peculiar and unpleasant taste. We ate a piece, but we could find nothing for our animals to feed upon. There are a large number of Senorians [sic] encamped here, resting their stock, before they undertake crossing the desert.... They gave us glowing accounts of the gold diggings, and had large quantities of the dust in their possession. This appears to be a general encamping place, but the stench arising from the number of dead animals strewed about is almost sickening. Packed up and left Carrizo creek at 3 o'clock p.m. Traveled up a narrow valley in a N.W. direction. The mountains on either side have a barren aspect, and the only vegetation in

the valley is the mezcal [sic] plant and a few stunted, prickly bushes. Seeing some palmetto trees on our right [Palm Spring] we judged we should find water there, and we were not disappointed. There are several springs, but the water was very bad, beside being polluted by the dead horses and mules that lay in and about them. We were obliged to encamp for the night, and left our animals to browse upon the few bunches of bear grass that grew around. Satisfied that we are now across the much dreaded desert, we lay down early and enjoyed the most comfortable night's rest we have had in a long time....

As Chamberlain suggests, miners were not the only travelers on the Southern Emigrant Trail. The Gold Rush had opened up a vast market for beef and mutton in California, and cattlemen and sheepmen from Texas, New Mexico, and northern Mexico soon took to the trail, driving their animals overland to sell to hungry miners.

Sheep made up most of the traffic, many of them coming from Mexico. In 1853 some 135,000 sheep were driven across the desert; they sold in the mines for about \$10 a head. Fewer came over the trail in 1854-55, but in 1856 some 200,000 sheep came to California on the Southern Emigrant Trail, followed by 130,000 more in 1857 (though by then the price had dropped to just \$3-4 a head). Losses were always heavy crossing the desert – sometimes reaching 70% of the herd –but the potential profits made it worthwhile.

The first cattle were said to have come over the Southern Emigrant Trail in 1848. During the Gold Rush, cattle prices in California jumped from just \$2 to \$20-30 a head. Cattle drives on the trail peaked around 1854, when over 60,000 head crossed the river at Yuma. Most of the cattle came from Texas.

The desert crossing was especially hard on the livestock. On his arrival at Carrizo in June of 1849, Asa B. Clarke wrote, "The whole distance, we passed carcasses of mules and horses, particularly at the end of the route; I should judge at least 30 or 40 a day." That fall, Lewis B. Harris noted in his diary:

It was really sickening to see the dead ani-



Old desert sign post along Coyote Wash in Imperial County, probably erected in the early 1900s. (Auithor's photo, 2002)

mals scattered along the road. For over 150 miles we were hardly ever out of the sight of a carcass and at the watering places it was almost impossible to remain on account of the stench. They were mostly pack mules but along the last part of the desert the oxen failed very fast.

Lt. Thomas Sweeny, who was stationed at Fort Yuma in 1851, wrote, "I have christened it 'Bone Desert' because the route is marked out by the line of bones and skeletons of oxen, mules, sheep and other animals that have perished while traversing it."

Beginning in the 1850s, several stage lines rolled along portions of the Southern Emigrant Trail. The first was the "Jackass Mail" (properly, the San Antonio and San Diego Mail Line), launched in July, 1857 by James E. Birch. Stage coaches were run as far as Yuma, then parcels and passengers were loaded on mules to cross the desert – hence the line's insulting nickname. The route left the trail above Vallecito and climbed the mountains on its way to San Diego.

But the Jackass Mail was quickly supplanted by the famous Butterfield overland stage, which ran 2,700 miles from Tipton, Missouri to San Francisco. Like the Jackass Mail, the Butterfield was subsidized by a substantial government mail contract. Service began in September, 1858. The fare for passengers averaged about \$150, and the jolting ride took about 23 days. The coaches were almost constantly on the move, day and night, pausing only to change horses. Passengers had to grab what sleep and meals they could along the way.

Reporter Waterman L. Ormsby was the only through passenger on the first westbound stage, and left a detailed account of his journey. "Vallecito," he wrote, "or Little Valley, is a beautiful green spot – a perfect oasis in the desert; it is about five miles square, surrounded by rugged timberless hills, and the green bushes and grass and hard road are a most refreshing relief from the sandy sameness of the desert."

"In the valley of San Felipe," he adds, "we saw a number of prosperous Indian ranches, where they raise corn and melons and live much like white folks."

The classic Concord-style stagecoaches were too heavy for the long pull across the California desert, so the Butterfield relied on open "mud wagons" to make the trip. Even so, a change station was needed at Palm Spring, between Carrizo and Vallecito, to switch out the tired horses.

The start of the Civil War in the spring of 1861 marked the end of the Butterfield. Yet despite its short history, the name has become ubiquitous in Southern California, leading to no end of confusion, with almost any staging operation likely to be called "the



The old Butterfield station at Oak Grove, as it appeared in the 1930s. It still stands today, along Highway 79, south of Temecula. (Author's collection)

Butterfield" by some forgetful old timer or careless historian.

But the end of the Butterfield did not mean the end of the Southern Emigrant Trail. Military travelers now made use of the trail.

In the early days of the war, the South made a concerted effort to control the Southwest and ultimately – they hoped – the rich gold mines of California. Rebel forces from Texas marched across New Mexico and declared Arizona a Confederate territory. This took them right to Southern California's back door at the Yuma Crossing, and Fort Yuma and the Southern Emigrant Trail suddenly became strategic points.

Several new military outposts were established in 1861 to guard Southern California from Rebel forces. One of these was Camp Wright, first established at Warners Ranch in October of 1861, but just five weeks later moved 20 miles up the trail to Oak Grove, where the former Butterfield station was converted into a supply depot and hospital.

Along with Confederate forces moving into the Southwest, there were also groups of Californians heading east along the trail to join the Confederate Army. One of these parties was led by Dan Showalter, a former State Assemblyman. But one of the men made the mistake of sending a letter ahead telling of their plans. It was intercepted by the Army, and soldiers from Camp Wright were deployed to stop Showalter and his men. They were captured on November 29, 1861 in the hills above Warners Ranch, and were imprisoned for quite a while at Fort Yuma.

Camp Wright was manned until June of 1862. After that there was no regular garrison stationed there, but it was used as a way-station by military supply trains and mail riders, and troops would occasionally stay there for a few weeks at a time – one of the last was a company of the California Native Cavalry in early 1865. Camp Wright was officially abandoned in December 1866.

Even with the war on, civilian travel continued over the Southern Emigrant Trail, and several of the old stations remained active. At Warners Ranch a new store appeared, built in 1862 by Cyrus Kimble a mile and a half above the old Butterfield station. The adobe ruins are still there, but are rapidly melting away.

After the war, there was a new rush of settlers along the trail. Many were from Texas, or the Southern states, looking to start a new life in California. Some of the best-known pioneer families in the Southern California backcountry came here during those years.

Several of the desert stations along the trail remained open for years. Carrizo was still occupied on into the late 1860s, and Vallecito seems to have stayed in business until shortly after the completion of the Southern Pacific railroad in 1877.

James E. Mason, a former "conductor" on the Jackass mail, returned to the area about that same time and took up residence in the old Butterfield station at Vallecito. He helped with the first full survey of the area in 1879, and immediately filed a homestead on the site, proving up his claim in 1884. Later his family moved up to the nearby valley that still bears their name. The old Vallecito station eventually fell into ruins, but was rebuilt in the 1930s, and is now a popular San Diego County park.

At Warners, Cyrus Kimble ran his store until his murder in 1865. In later years, Henry Wilson – who had previously been down at Carrizo – took over the store and ran it until about 1920. Author J. Smeaton Chase visited there around 1916:

An old pioneer, Wilson by name, keeps a pretence of a store on this road, about midway between Warners and the San Felipe. As a store it is merely a joke, and I take its real purpose to be that of a trap to detain the passer-by until the old fellow has satisfied his curiosity. He is the antiquity of the region, but unfortunately is so deaf that conversation, short of roaring, was impossible.

A few miles further on, at the fork of the trail, was the headquarters of the Warner Ranch. The adobe that still stands there was long assumed to have been built by J.J. Warner, who received a Mexican grant to the valley in 1844. But in fact, it was built in 1857 or '58 by Ramon and Vicenta Carrillo, the new owners of the ranch. It also served as a Butterfield stage stop. Warner's adobe was

across the creek; he was burned out by the Indians in 1851, and his home has long-since melted away.

Some of the other Butterfield stations in the area later became private homes. Joseph Gilfthaler moved into the abandoned stationed at Aguanga in the early 1860s. Since he was from Germany, the place became known as "the Dutchman's." To complicate things, Gilfthaler sold out in 1864 to another German immigrant, Jacob Bergman, so the Dutchman name survived, and has misled many people as to just when the Bergmans arrived. The family is still in Aguanga to this day.


The last important cattle drive along the trail was in 1890, when Walter Vail sent over 900 head from his Empire Ranch near Tucson, Arizona to the Warner Ranch. He had been shipping cattle by rail, but the Southern Pacific had raised their rates, so Vail decided to prove to the railroad that he didn't need them. It worked, and the old rates were resumed.

Local travel continued on the Southern Emigrant Trail in the 1890s, and so San Diego County erected a series of directional signs, giving the mileage to the nearest water. One of the old signs still stood on a rise above Vallecito Creek in the 1940s, when some wag painted "Hollywood & Vine" on it. The name stuck, and the original pole (now topped with a new sign) still survives.

Traffic along the trail increased after 1900, with the opening of the Imperial Valley for farming. Some prospective farmers even tried their luck as far north as Carrizo and Harpers Well.

Harpers Well was one of several oil wells drilled on the desert during a short-lived oil

(Continued on Page 16)



The old Warner Ranch adobe (center) served as a Butterfield Stage station, and headquarters of the Warner Ranch for many years. But recent research has shown that it was not built by J.J. Warner. This photo ws taken looking south from the site of Warner's 1849 adobe, across the creek (Author's photo, 2005)


Remembering Andy

Andy Dagosta was one of the main reasons I joined the Los Angeles Corral of The Westerners after my father's death. I wanted to maintain ties with friends Dad had in the group. Andy was a good friend to Dad, as well as to me.

The first piece of art that I ever bought was a watercolor of a saloon by Andy. It still hangs in my living room. My Dad picked it out for me at the Rendezvous in 1982.

I didn't actually meet Andy until I attended the Rendezvous for the first time in 1984 or 1985. Andy, his friend Max Barnett, and I hit it off from the start. After I left the state and couldn't attend the Rendezvous, Dad would tell me how it went. He usually started off with "Andy and Max asked how you are doing."

One of the years that I was gone, Dad played a little joke on Andy at the Rendezvous. He saw Andy bidding on a book at the auction. Every time Andy would bid, Dad would raise the bid. He saw Andy shooting him dirty looks but pretended that he was unaware of them. When the bidding was over, Dad was the high bidder.



They both sat at the same table for dinner afterwards. Andy was a bit frosty at first but by the end of dinner was swapping yarns with Dad again.

Later, Dad helped Andy take his unsold art out to Andy's car. While doing this, he tried to slip the book, with a note inside, into Andy's vehicle. Andy caught him in the act.

A couple weeks later, Dad received a package from Andy. Inside was a beautiful little watercolor of a saloon. A note was tucked in with the painting. It read as follows: "Here's looking at you John. You're a sly fox but you're up against the Italian stallion. I told you I'd get even." This watercolor, with the note attached to the back, is still in my mom's living room.

I called Andy the day before our April meeting this year. It had probably been about around a year since we had last talked. I'd been living back in California for over four years, and I'd still never been to his home. I told him I would stop by and visit on my way down to the monthly meeting.

I arrived the next day and spent a couple of hours shooting the breeze with Andy and Vernice. Andy's memory was a little fuzzy on some things, but other things were crystal clear. He asked who of the old timers still came to the meetings. When I mentioned Ernie Hovard's name he jumped right in and asked if he had ever told me the story of how they met.

Andy then told me that in 1946, following the war, he decided to move to California. When he told his brother this, his brother asked him to contact a shipmate that lived in California. His brother's friend from the Navy was Ernie Hovard.

When I left Andy's house to go to the meeting, I had a smile on my face. Every time I talked to Andy, whether in person or on the phone, he had that affect on me. I will always be glad that I took the time for what turned out to be our final visit.

At the service for Andy, he was characterized as a "gentleman." I most wholeheartedly agree, that word fits Andy perfectly. However, I have one other word that also describes our old friend – Westerner. – Tim Heflin

Southern Emigrant Trail

(Continued from Page 12)

boom in 1900-01. None of them were ever particularly successful, but oil exploration continued on the desert on into the 1930s.

Local cattle drives, desert homesteaders, prospectors, and even a few hearty tourists continued to follow the Southern Emigrant Trail between Warners and the Imperial Valley in the 1910s and '20s.

The automobile was coming along by then, and so in 1929 a group of road boosters selected part of the old trail as the route for the new Imperial Highway, hoping to give Los Angeles its own link to the desert. For more than 40 years, the Imperial Highway Association lobbied state and local agencies to build the road, and bits and pieces got paved or improved. But it was not until 1961 that the final stretch was paved up over Sweeny Pass.

The last of the old Southern Emigrant Trail had been replaced by a highway. It had been more than 130 years since the first Mexican explorers found their way across the desert on a sandy, winding trail.

Take A Drive ...

Much of the Southern Emigrant Trail across Riverside and San Diego counties can easily be followed on paved highways. Take Interstate 15 south from Corona to Temecula (or better yet, follow the old Temescal Canyon Road to Lake Elsinore, then take Grand to Central to Palomar, which becomes Washington and finally Jefferson, and brings you into old Temecula. It's not that hard with a good map.)

From there, take Highway 79 south through Aguanga and Oak Grove to the Warner Ranch. Turn down County Road S-2 and you can drive all the way to Interstate 8 at Ocotillo, passing San Felipe, Box Canyon, and Vallecito. You'll miss the site of the Carrizo Creek Butterfield station (accessible only by well-equipped fourwheel-drive), but you'll see lots of beautiful desert country along the way.



Corral Chips

Spotted at a recent E Clampus Vitus plaque unveiling near Las Vegas, Nevada were Corral members **Abe Hoffman**, **Glenn Thornhill**, **Phil Brigandi**, **Mark Hall-Patton**, and **Sid Blumner**. The historical marker commemorates the 78-year-old Railroad Pass Casino, the oldest continually operating gambling house in the state. It was placed by the Queho Posse Chapter. **Hall-Patton** is a former Noble Grand Humbug of the chapter. **Blumner** is a former Sublime Noble Grand Humbug of the ECV.



(Photo courtesy Abe Hoffman)

A slightly more genteel crowd met at Villa Gardens in Pasadena on July 25 for their annual summer birthdays luncheon in honor of 97-year-old **Glen Dawson**. After lunch, many of the guests headed over to The Huntington Library, for a special behind-the-scenes tour. Corral members taking part included **John Robinson** (marking his 80th birthday), **Froy** and **Millie Tiscareño**, **Msgr. Francis Weber**, and the twin birthday boys, **Willis** and **Bill Osborne**.