


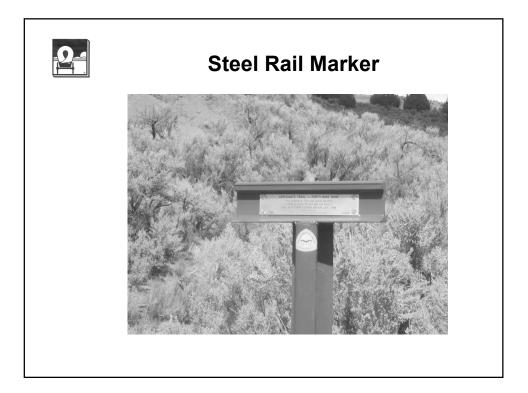


0_	Trail Markers
Carsonite:	Carsonite International White or Brown CRM3066 5' 6" long 3.75" wide 2.5 pounds About \$30.00 each with decals
Steel Rail:	6' long with 18" horizontal top rail 2.5" x 12" plate bolted to fishing Engraved diary quote for location
Novalloy:	Interpretive sign Aluminum; gold lettering on black panel
Concrete:	BLM favorite 6' long 8" at bottom tapered to 4" at top
Decals:	BLM, USFS, USFWS or NPS labels Metal or plastic on posts or trees Trail name decal


















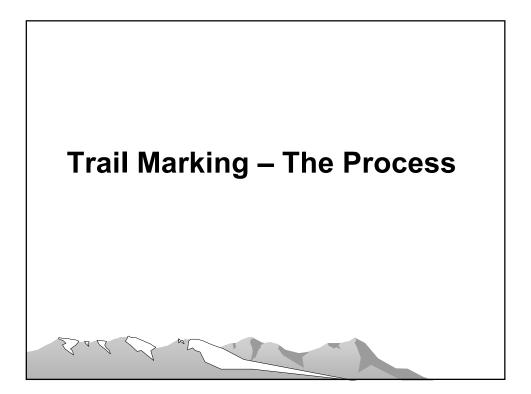


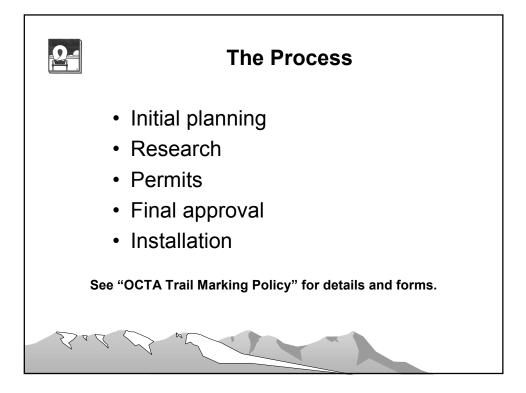


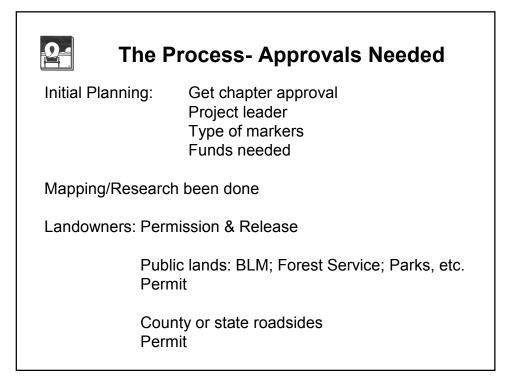


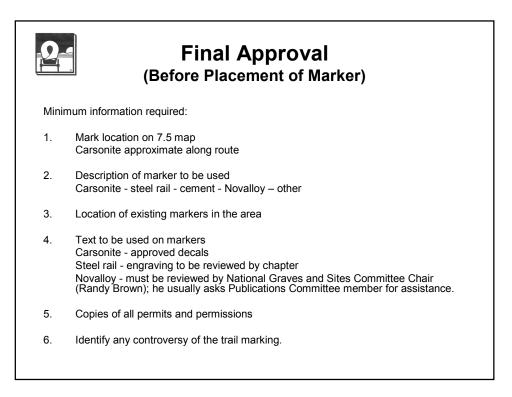


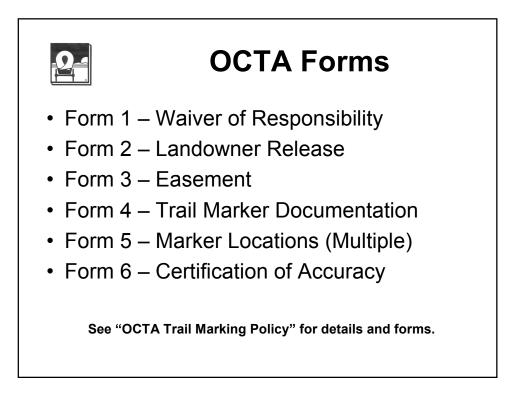














	<b>Form 1 - Personal Waive</b> The undersigned space that neither the Organo California Toulk Association (OCTA), its dimension- officers, employees, and ageins, not, to be exactle along the permittohe, any prizza or public (rate or fielders) instrumentality of effects or produce the person of the structure and the travelue, in constraints with a space of any meeting or convention of OCTA, shall have any responsibility or labelity, in whole or no part for any long listic or constraints of a space or labelity with the real-hand in the structure of th		
Form 1 Waiver	Signed:       Der:		



	FORM 3 - LASEMENT FOR TRAIL MARING POSTS SAUTH FORM The undersigned hereby grants to the Orogono Calibration Truth Association, a non-profit corporation, and in members, agents and representatives, successors and assigns, (herein indrividually and collectively referred to as "OCTA"), due night in presentative terms trup on the preperty described below to instill, minimin, and replace, as necessary, a post or posts to mark the route or site of a passner or emigrant trul at the location or locations indicated on the driving or may attached herein, marked "Exhibit", and by this reference muscle a part of this document. For this paperod sho due undersigned further agrees to preserve and maintain undividuable whatever remainst or evidence of such trulk(s) still in exist on the soid property, as also described below and en the soid Exhibit" The legal description of the subject property is:
Form 3 Easement	The trail remnant or evidence still in existence are
	State of County of day of 20_, by The foregoing instrument was achnowledged before me this day of, 20_, by Notary Public Truit Marking Ferm 3 doc D/W Created on 3/0 2004 9/12:00 AM



2-	FORM 5 - TRAIL MARKER LOCATIONS           Trail         Date           Marker Ne.         Lauginale         UTM E           Marker Ne.         Longinale         UTM E         Elevation           Notes Description:         Trail         Trail         Elevation
	Mariar Ne.         Longinale         UTM E         UTM N         Elevation         Form 4?           Notes Description:
Form 5 Marker Locations (Multiple)	Marker Ne. Lastinde Longinale UTM E UTM N Elevation Form 4? Mortes Description:
	Mariker No. Latitude Longitude UTM E UTM N Elevation Form 4? Notes Description: Mariker No. Latitude Longitude UTM E UTM N Elevation Form 4?
	Notes Description:
	Notes Description:
	Tmil Minking Form 5.dec D/W Created on 3/30 2004 0:12:00 AM

	FORM 6 - CERTIFICATION OF TRAIL REMNANT LOCATION (Required for concrete posts, sted posts and Novalloy padentil markers) Authentication for Installation of OCTA Marker No Commants:		
Form 6 Certification	Certification: The undersigned hareby certifies that the f knowledge and information knewn to the same, this Name		
	Trail Matiking Form 6.doc D/W	Created on 3:90:2004 9:13:00 AM	

Summary					
	Carsonite	Novalloy	Steel		
OCTA Form	Posts	Pedestal	Rail Markers**		
<ul> <li>2 Owner Release</li> <li>3 Owner Easement</li> <li>4 Single Marker Location</li> <li>5 Multiple Marker Locations</li> <li>6 Authentication</li> </ul>	Desired Optional Optional <b>Required</b> Optional	<b>Required*</b> Optional <b>Required</b> No <b>Required</b>	<b>Required*</b> Optional <b>Required</b> No <b>Required</b>		
<ul> <li>* Superceded if easement is granted</li> <li>** And other "permanent" markers such as concrete posts</li> </ul>					
Sal Contraction					

